



Public Meeting Ground Rules

Ground Rules for Participation

- The presentation portion of tonight's meeting will be livestreamed on YouTube for those to observe remotely. The livestream will end following the end of the presentation.
- Comments on the YouTube page are enabled and will be reviewed as we prepare public feedback summary for this meeting.
- A <u>video recording</u> and <u>transcript</u> for the hearing-impaired will be made available.

This document was prepared with funding provided by the New York State Department of State under Title 11 of the Environmental Protection Fund.





Agenda





Project Schedule





YOU'RE INVITED!

Tuesday, November 16, 2021

6-7:30pm Virtual Meeting

Join Here or Use the Link Below



A Public Information Meeting for the Harborside Master Plan

City of Plattsburgh

The City of Plattsburgh has begun preparing a Master Plan for Harborside in the Dock Street Landing area on Lake Champlain and the Saranac River. The Plan will include preliminary designs for an Environmental Learning Center, an exercise trail, farmers market area, and recreat amenities and will provide connections betwithe 30-acre Harborside site and redevelopr opportunities on Lake Champlain and in the Codowntown.

To create a successful and inclusive participation from members of the public like you needed. This Public Information Meeting (PIM inform residents and stakeholders of the proprogress. Topics will include:

- Vision for Harborside
- · Priority Amenities and Accessibility
- · Identification of Stakeholder Groups
- · Preliminary Conceptual Plans

The link for public access is as follows: https://us06web.zoom.us/j/81426225361

Provide your input

VIRTUAL PIM SUMMARY

- November 16, 2021
- Introduce the project to the public
- Generate initial feedback on preliminary concepts







Community Survey Summary



City of Plattsburgh Harborside Master Plan Community Survey – January 2022

City of Plattsburgh Harborside Master Plan

Summary of Responses from the Community Survey, January 2022

The City of Plattsburgh is developing a Master Plan for its Harborside Lakefront and Riverfront subareas. In order to gather public input on the project, an online survey was available to the public from January 14 to January 25. During that time, 1,094 people took the survey. Participants were asked a total of 18 questions about their ideas, priorities, and concerns about the future of Plattsburgh's Harborside site. Survey questions were a combination of multiple-choice, ranking criteria, and some open-ended responses for issues or concerns not covered within the survey.

Question 1- Are you a resident of the City of Plattsburgh?

Yes



The City of Plattsburgh

February 2 . 3

Feeling like #waybackwednesday with vintage postcards of Plattsburgh train station and harborside!

Thank you to over 1,000 people who took the Harborside Masterplan Survey. Your feedback will contribute to the preliminary site layout and concept plan currently being designed. Stay tuned for a public workshop in late March or early April. Congrats to our lucky gift card winner: Lorraine Torgesen! We have sent you an email to claim your prize.

Thank you local resident, Susan Picard for sending us a fantastic collection of vintage postcards from Plattsburgh!

#giftcard #postcard #vintagepostcards #publicworkshop #cityofplattsburgh #northcountryny #discoverplattsburgh #adkcoast #plattsburghny #downtownplattsburgh #harborsidemasterplan



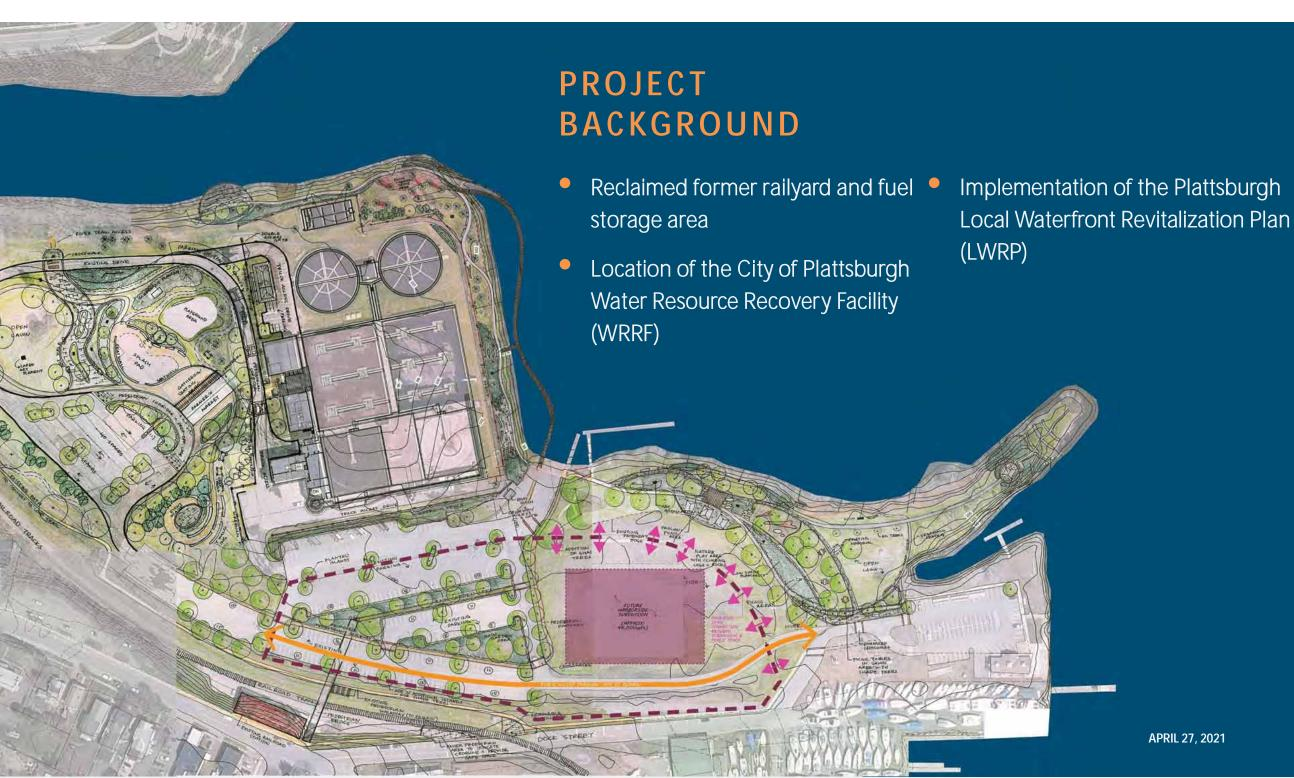


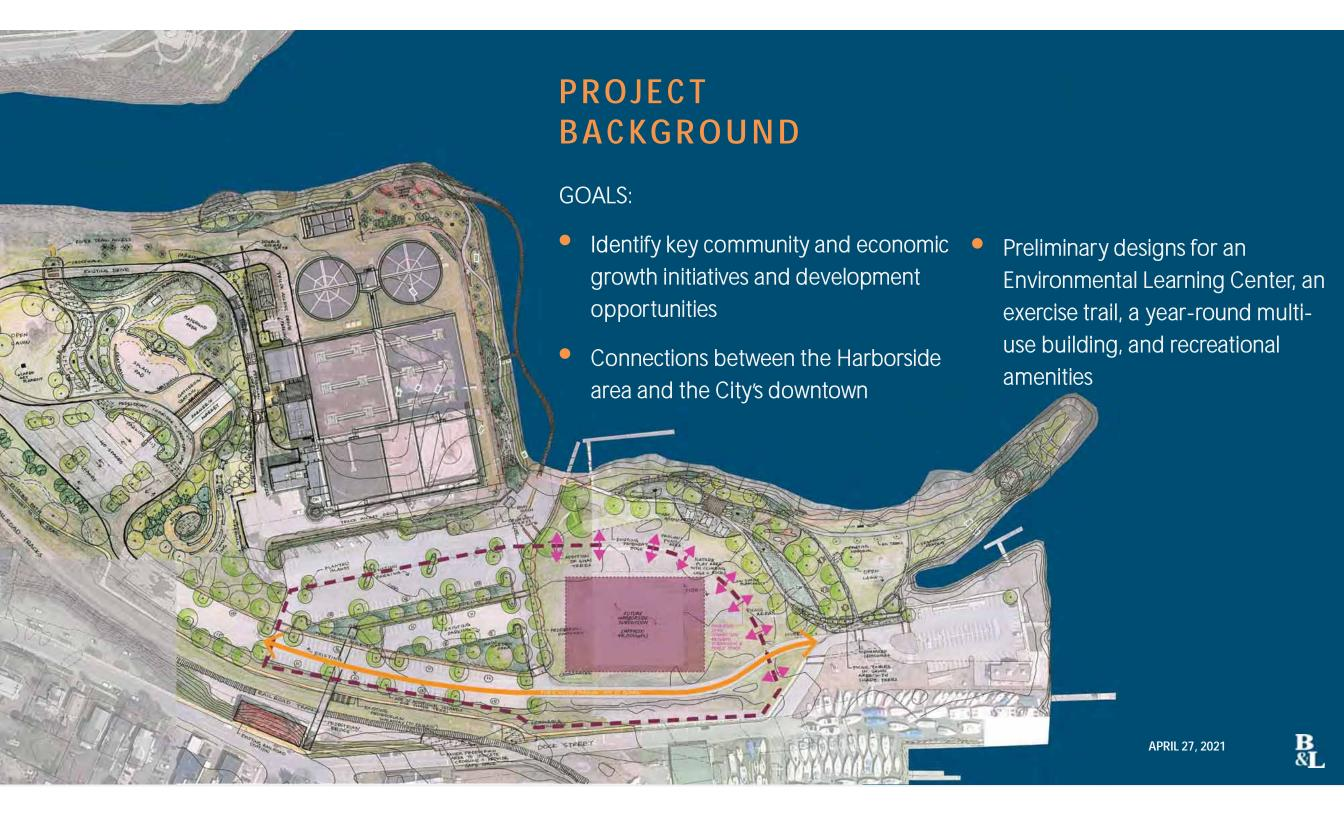
Community Survey Summary

- 1100 participants from January 14-25
 - 53% said they don't visit Harborside because there isn't enough to do
 - 53% access Harborside Lakefront via Dock Street, 22% via
 Green Street. 42% access the Riverfront Subarea via Durkee
 Street Ped Bridge
 - 65% favor active recreation as high priority at Lakefront
 - 54% favor whitewater recreation as high priority, another 32% as medium
 - 69% believe Harborside is lacking passive recreation
 - A popular open form comment was for Harborside to be appealing to people of all ages

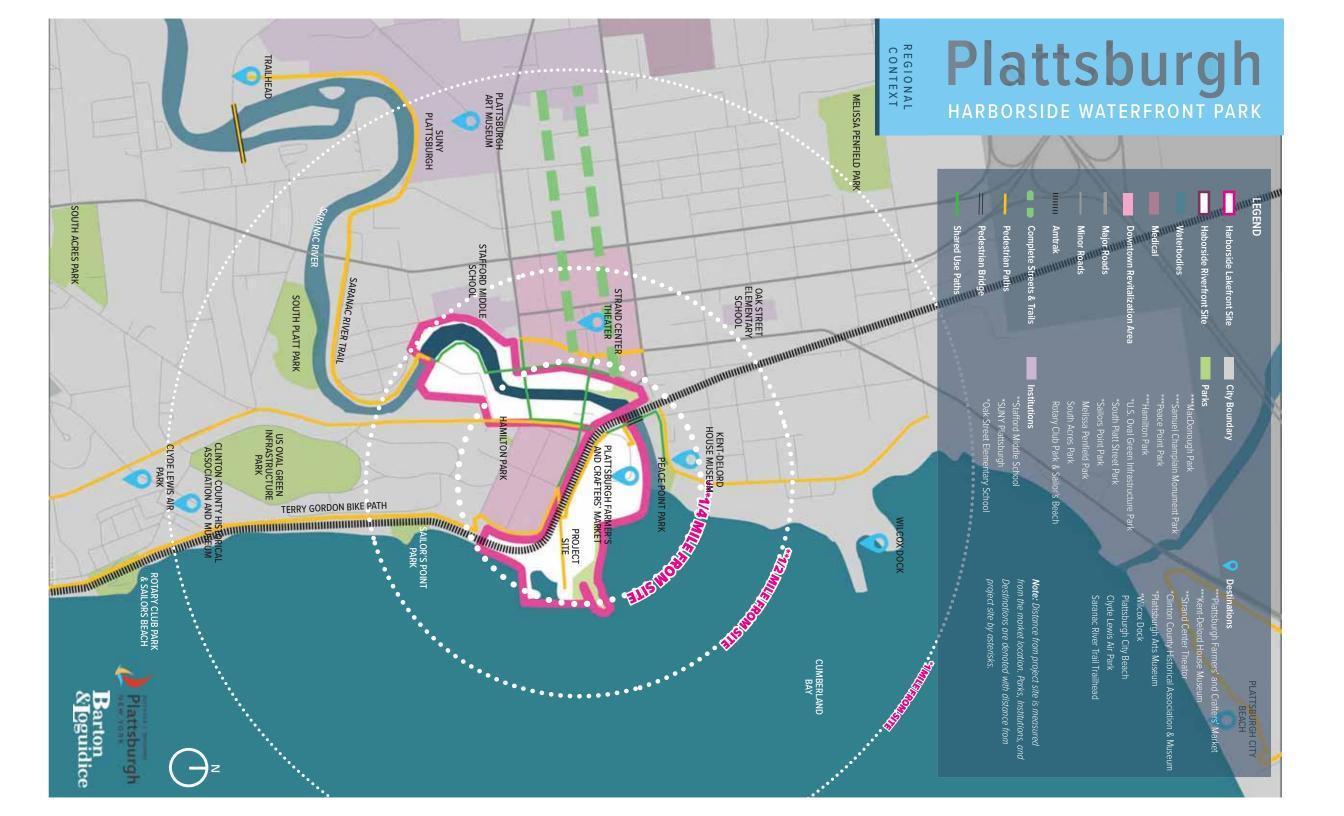














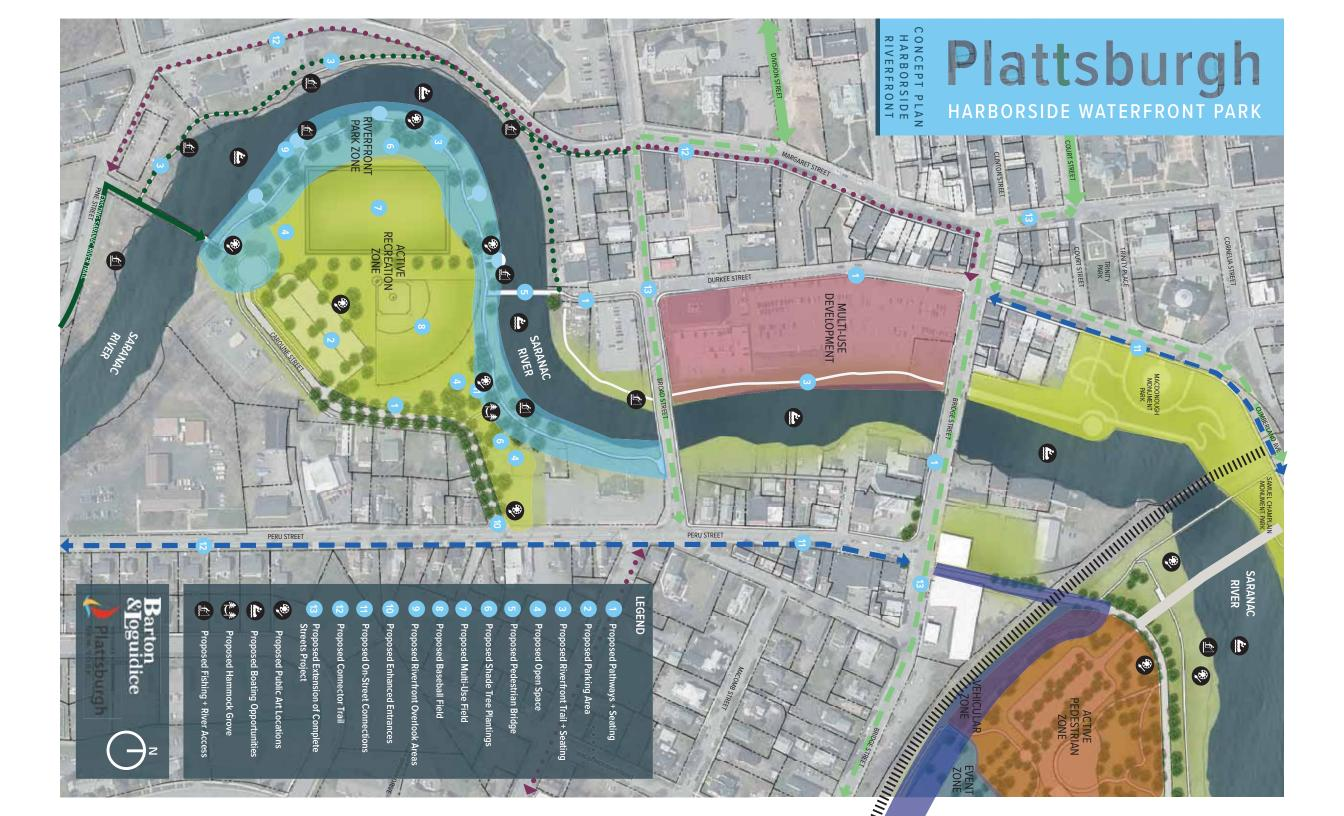


Preliminary Concept Plans

- Based on:
 - Committee Input
 - Relevant previous plans
 - Public Input
- Inventory Plans and Preliminary Concept Plans for:
 - Harborside Lakefront: adjacent to the WRRF and bay
 - Harborside Riverfront: reclaimed NYSEG site and riverside area









Detailed Enlargement Plans



Overall Site Plan ENLARGEMENT KEY PLANS

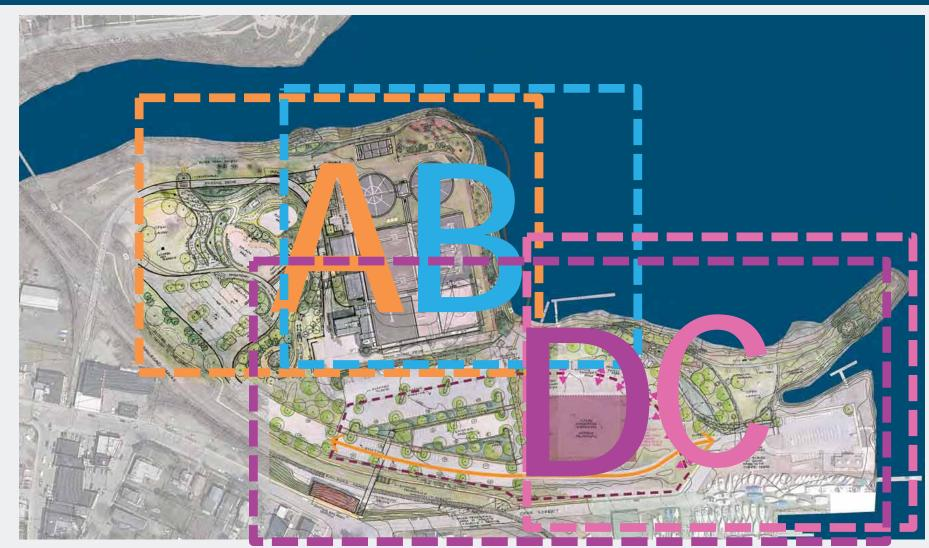
A - FARMERS' MARKET

B – HARBORSIDE BOARDWALK

C – WATERFRONT TRAIL

D – SUBDIVISION PLAN

E - NYSEG SITE



















Farmers' Market Area Concept Plan

Enlargement Plan A

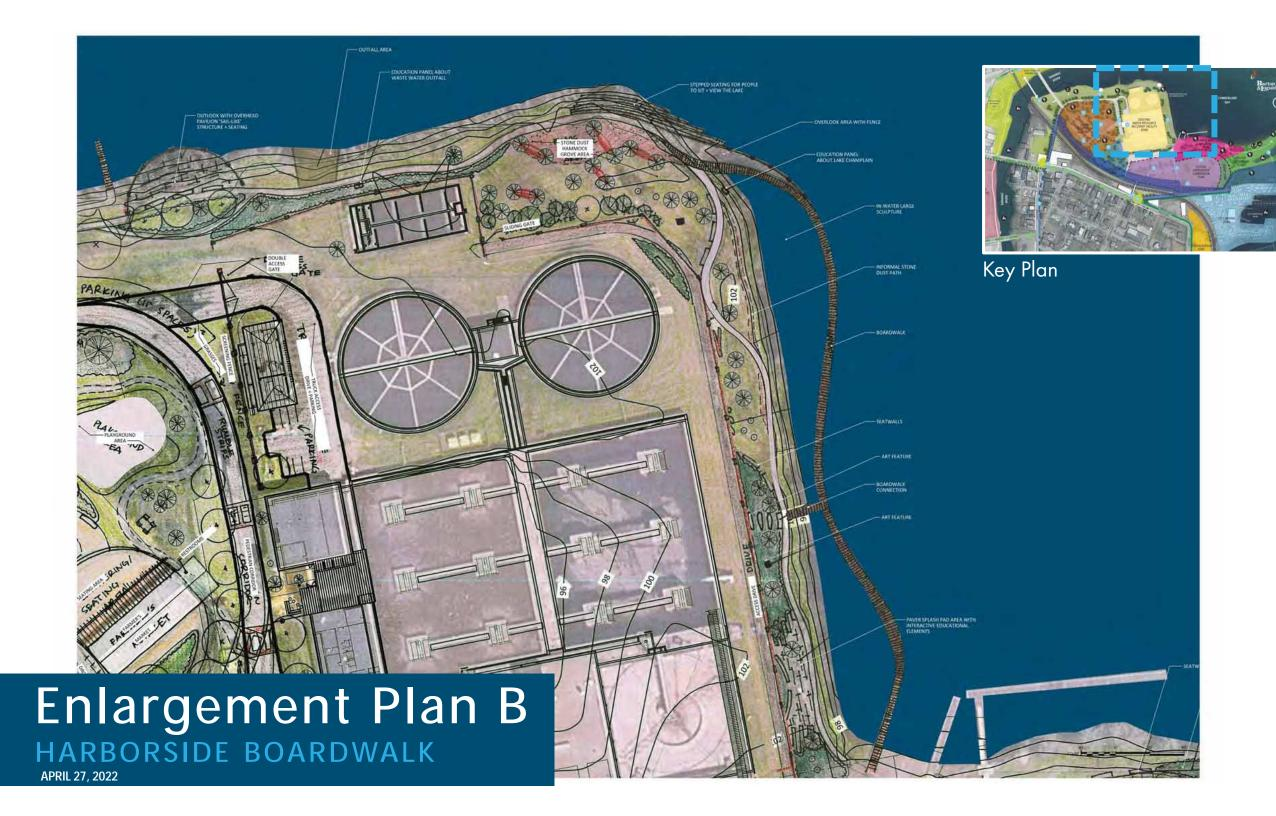
FARMERS' MARKET AREA

The Farmers' Market concept plan accommodates a variety of spaces to enhance and expand on the City's existing Farmers' Market area including: gathering areas with seating, a playground, an informal plaza area with splash pad features, an open lawn area, and an art walk with a series of art installations and public art pieces. There is also a large pedestrian corridor between this large public space and the Water Resource Recovery Building.

Event Space

APRIL 27, 2022

CITY OF PLATTSBURGH | HARBORSIDE MASTER PLAN





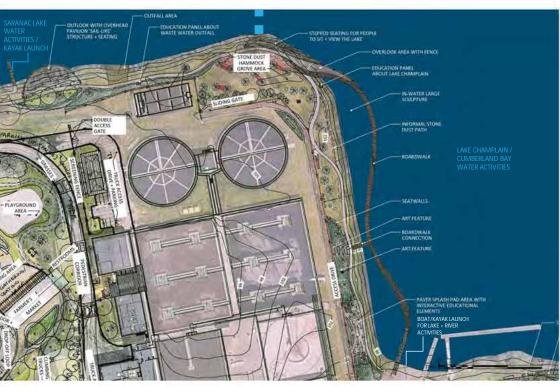

















Enlargement Plan B HARBORSIDE BOARDWALK


The Harborside Boardwalk consists of a trail for pedestrians along the waterfront and a serpentine boardwalk that extends within Cumberland Bay creating an interpretive loop walk highlighting the Bay and the WRRF. A number of public spaces and seating are located along the trail, encouraging a variety of experiences for park users; including: a waterfront splash pad, stepped seating along the shoreline, and a grove of hammocks for public use. CITY OF PLATTSBURGH | HARBORSIDE MASTER PLAN




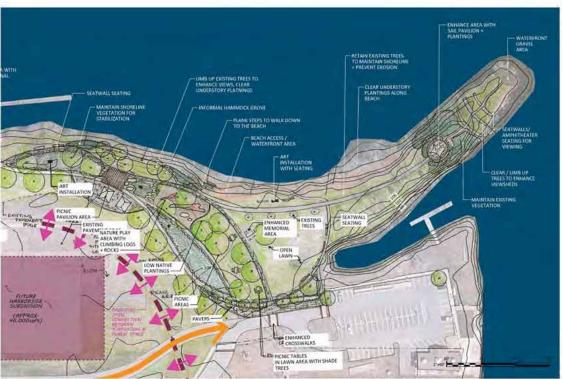














Seat Wall Public Art

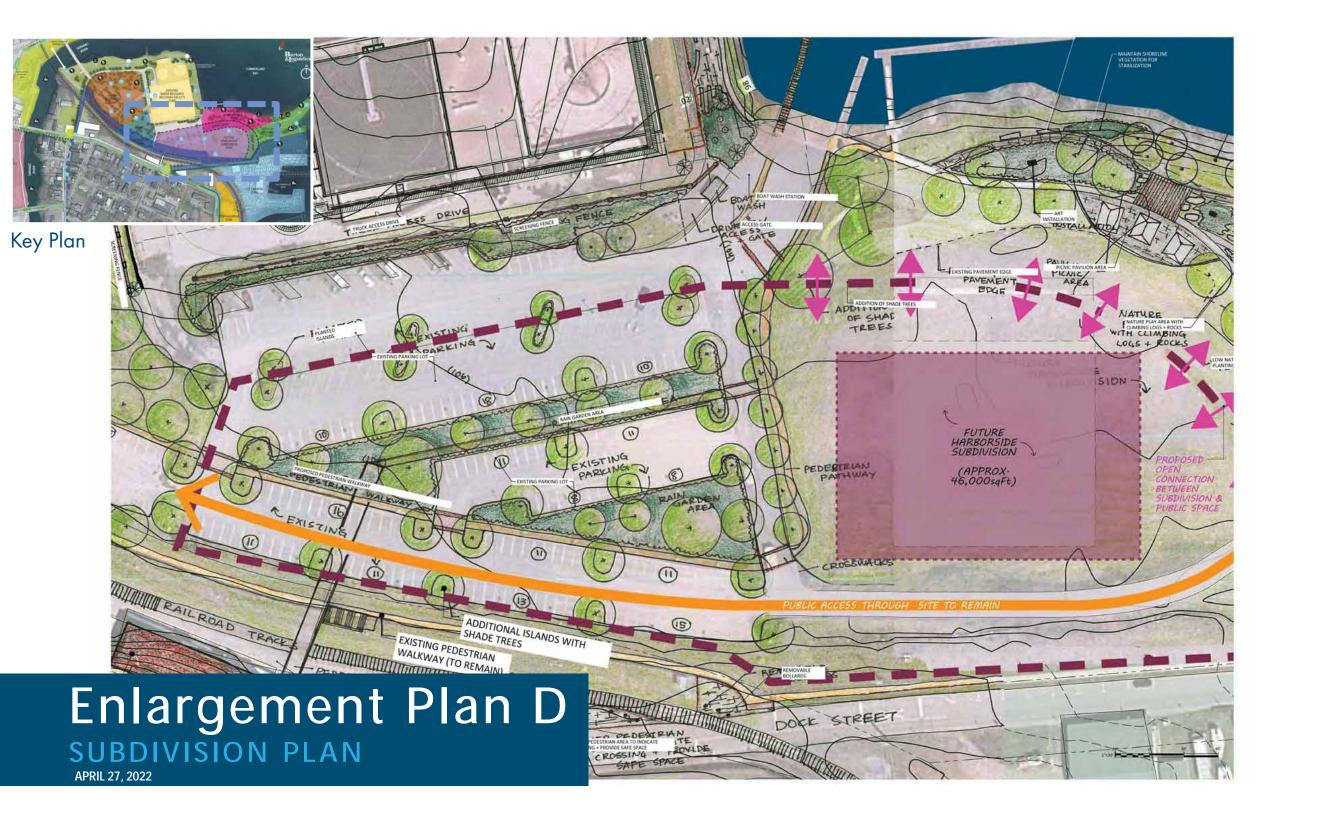
Waterfront Trail Concept Plan

Enlargement Plan C WATERFRONT TRAIL

The Waterfront Trail meanders along the waterfront and encourages park users to wander down to various beach areas allowing for a variety of access and views to the water. Other pathways intersect this area creating rooms for different passive uses, including: a grove of hammocks along the shoreline, nature play pockets, picnic pavilions, access to an enhanced memorial space, and access to an natural overlook area that extends into the Bay.

CITY OF PLATTSBURGH | HARBORSIDE MASTER PLAN

APRIL 27, 2022

















Enlargement Plan E

NYSEG SITE

APRIL 27, 2022

The NYSEG Site consists of a large open lawn area accommodating a multi-sport field, a loop trail, restroom facilities, and a parking area. A series of grassy knolls are located along the riverfront to provide seating with views to the lawn area and towards the Saranac River. A riverfront trail meanders along the shoreline and provides access to the river and opportunities for fishing, river access, and overlooks. The installation of river hydraulics provides opportunities for new interesting experiences and water activities for park users.

CITY OF PLATTSBURGH | HARBORSIDE MASTER PLAN





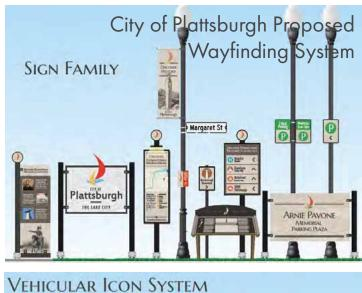


















WAYFINDING SIGNAGE

HARBORSIDE WATERFRONT PARK














INTERPRETIVE SIGNAGE

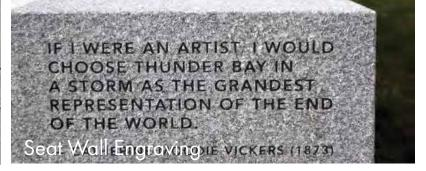
HARBORSIDE WATERFRONT PARK













INTERPRETIVE SIGNAGE

HARBORSIDE WATERFRONT PARK

APRIL 27, 2022




Environmental Learning Center



Environmental Learning Center

- Propose functions of the ELC, develop proposed layout design, exhibit composition, programming, and operations format
- Focus on the <u>water cycle</u> and the WRRFs role in it
- Led by team members Aubertine & Currier, Inc. and Hadley Exhibits, Inc.
- Examples:
 - ECHO: Leahy Center for Lake Champlain, Burlington, VT
 - Wild Center, Tupper Lake, NY



Source: Trip Advisor











ibertinecurrier com

Phone: (315)782-2005 Fax: (315)782-1472

The above Archhot. Engineer or Land Surveyor states the to the best of lish or throusdegs, information and balef, the plans and specifications are in accordance with plans and specifications are in accordance with a populculate requirements of law Ver Visit Sate I. and visit and the second of lives York State I. are visit and the direct supervision of a Registerie Architect. Licenteed the direct specification of a Registerie Architect. Licenteed that all this or hor seal and also enfortiesters a Visit and the or signature, dute and a specific description of the ablestion.

PLATTSBURGH WRRF WEST SIDE CONCEPT

PROJECT NO: 2018-100
SCALE:
DRAWN RY: SMP

EXTERIOR RENDERING









ibertinecurrier com

Phone: (315)782-2005 Fax: (315)782-1472

The above Archhest. Engine or Land Gurryper states that whe herd in the orthorology, fellowands and balled, the plans and specifications are in accordance with a specification are in accordance with a specification are in accordance with a specification of the result of any specification of New York State Law for any specification of New York State Law for any specification of New York State Law for any specific and produced and Surveyor to although the deces specification of a Regardered Architect, Licensed Professional Engineer or Licensed Land Surveyor to although the document in any air, Il about, such Entires shall all for or the sold and for notification "lained by Michael By Mi

© COPYRIGHT __2022_ ERTINE and CURRIER ARCHITECTS, ENGINE

PLATTSBURGH WRRF WEST SIDE CONCEPT

PROJECT NO: 2018-100.001

SCALE:

DRAWN BY: SMP

EXTERIOR RENDERING









ibertinecurrier com

Phone: (315)782-2005 Fax: (315)782-1472

The above Archhest. Engine or Land Gurrypur states that the best of the for throutlegh, information and balled, the plans and specifications are in accordance with a specification star in accordance with a specification start in a size of the specification of the land of the specification of the land of the specification of a Regarited Architect. Licensed of New York State Law for any person, unless sorting under the direct supervision of a Regarited Architect. Licensed Professional Engineer or Licensed Land Sturveyor to alter the document in symp. Ill baster, such brosse shall affect to chemical specification with their or specification of the confidence of the confidence of the specification of the spec

© COPYRIGHT __2022_ IERTINE and CURRIER ARCHITECTS, ENGINEE

PLATTSBURGH WRRF WEST SIDE CONCEPT

PROJECT NO: 2018-100.1 SCALE:

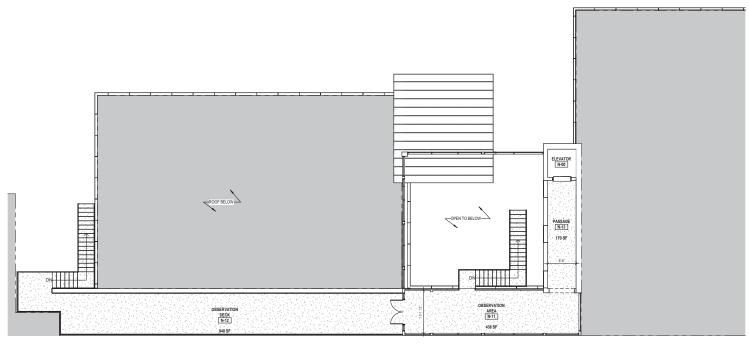
1-08

EXTERIOR RENDERING

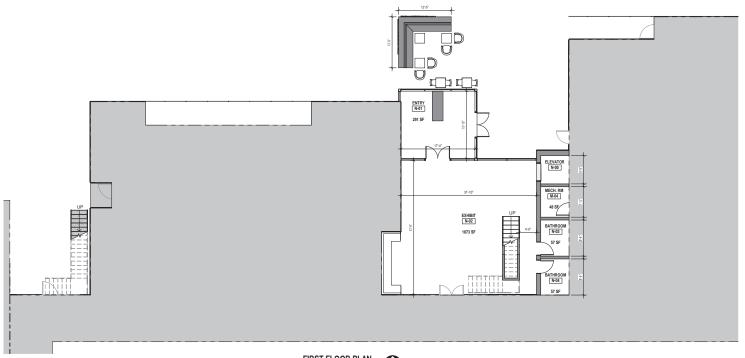
A3

3

| PROPOSED SPACE SCHEDULE | |
|-------------------------|-----------------------|
| SPACE | SPACE |
| FIRST FLOOR | |
| ENTRY | 291 FT ² |
| EXHIBIT | 1,073 FT² |
| BATHROOM | 57 FT² |
| BATHROOM | 57 FT² |
| FIRST FLOOR TOTAL | 1,478 FT² |
| | |
| SECOND FLOOR | |
| PASSAGE | 170 FT ² |
| OBSERVATION AREA | 438 FT ² |
| OBSERVATION DECK | 940 FT² |
| SECOND FLOOR TOTAL | 1,548 FT ² |
| · | |
| TOTAL SQUARE FOOTAGE | 3,026 FT ² |















ubortinocurrior com

Phone: (315)782-2005 Fax: (315)782-1472

The above Archheck Enginer or Land Gurryper states in she had not he for throuldegh, elibration and bladi. the plans and specifications are in accordance with applicable requirements of her VerS State. It is a violation of New York State Law for any person, varies society under the direct supervision of a Regastreed Architect, Licensed Professional Engineer or Licensed Land Surveyor to latter this commerties may will hatter quick princere shall aff her or her soul and the notification "altered by flootings" his or spiritum, faither and as people description of the "Mix or spiritum, faither and as people description of the spiritum faither and spiritum faither

© COPYRIGHT __2022_ BERTINE and CURRIER ARCHITECTS, ENGINEER

PLATTSBURGH WRRF WEST SIDE CONCEPT


 PROJECT NO:
 2018-100.001

 SCALE:
 As indicated

 DRAWN BY:
 SMP

FLOOR PLANS











Phone: (315)782-2005 Fax: (315)782-1472

PLATTSBURGH WRRF WEST SIDE CONCEPT

PROJECT NO: 2018-100.001

INTERIOR PERSPECTIVES











UBERTINE URRIER

522 Bradley Street Watertown, New York 13601

Phone: (315)782-2005 Fax: (315)782-1472

PLATTSBURGH WRRF WEST SIDE CONCEPT

BUILDING ELEVATIONS AND PERSPECTIVES









Phone: (315)782-2005 Fax: (315)782-1472

PLATTSBURGH WRRF WEST SIDE CONCEPT

EXTERIOR RENDERING





Next Steps

PROJECT TEAM

- Catalog Feedback from PIM #2 and adjust plan priorities accordingly
- Detailed Design Plans for Harborside Area
- Environmental Learning Center Plans and Programming Analysis
- Cost Benefit Analysis of Recommendations
- Draft Harborside Master Plan July 2022

STAKEHOLDERS IN PLATTSBURGH

Stay informed

https://www.cityofplattsburghny.gov/department/communitydevelopment/harborside-master-plan

- Let us know what you think:
 - Comment function on Project Website!
 - https://www.cityofplattsburghny.gov/form/public-comment-form-forharborsi
- Public Meeting #3
 - July 2022

